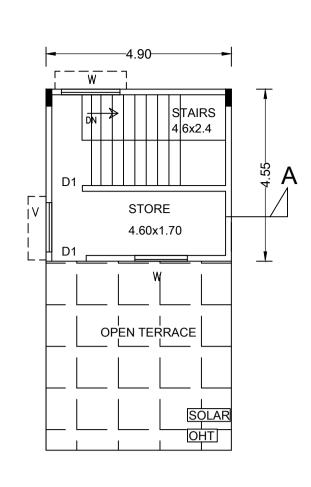
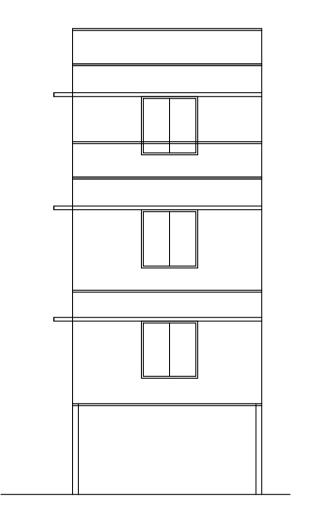


FIRST FLOOR PLAN

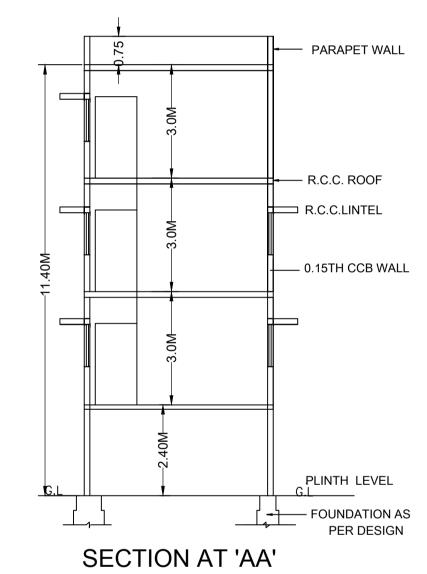


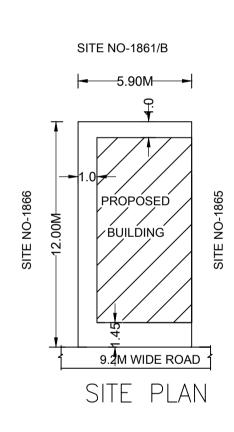
SECOND FLOOR PLAN





FRONT ELEVATION





Block: A(R1)

Floor Name	Total Built Up Area	Deductions (Area in Sq.mt.)	Proposed FAR Area (Sq.mt.)	Total FAR Area	Tnmt (No.)	
	(Sq.mt.)	Parking	Resi.	(Sq.mt.)		
Second Floor	22.30	0.00	22.30	22.30	00	
First Floor	46.80	0.00	46.80	46.80	00	
Ground Floor	46.80	0.00	46.80	46.80	01	
Stilt Floor	46.80	39.24	0.00	7.56	00	
Total:	162.70	39.24	115.90	123.46	01	
Total Number of Same Blocks :	1					
Total:	162.70	39.24	115.90	123.46	01	

SCHEDULE OF JOINERY:						
BLOCK NAME	NAME	LENGTH	HEIGHT	NOS		
A (R1)	D2	0.75	2.10	02		
A (R1)	D1	0.81	2.10	01		
A (R1)	D1	0.91	2.10	03		
A (R1)	M.D	1.10	2.10	01		

SCHEDULE OF JOINERY:						
BLOCK NAME	NAME	LENGTH	HEIGHT	NOS		
A (R1)	V	1.00	0.60	05		
A (R1)	W	2.10	1.20	01		
A (R1)	W	2.20	1.20	11		

# UnitBUA Table for Block :A (R1)

		\ /				
FLOOR	Name	UnitBUA Type	UnitBUA Area	Carpet Area	No. of Rooms	No. of Tenement
SECOND FLOOR PLAN	SPLIT r1	FLAT	0.00	0.00	1	0
GROUND FLOOR PLAN	SPLIT r1	FLAT	115.89	115.89	3	1
FIRST FLOOR PLAN	SPLIT r1	FLAT	0.00	0.00	3	0
Total:	-	-	115.89	115.89	7	1

ock USE/SUBU	JSE Details

look GOE/GOBGGE Betailig							
Block Name	Block Use	Block SubUse	Block Structure	Block Land Use Category			
A (R1)	Residential	Plotted Resi development	Bldg upto 11.5 mt. Ht.	R			

# Required Parking(Table 7a)

10401100 1 01111119(10010 10)									
Block	Type	SubUse	Area	Ur	nits		Car		
Name	Турс		(Sq.mt.)	Reqd.	Prop.	Reqd./Unit	Reqd.	Prop.	
A (R1)	Residential	Plotted Resi development	50 - 225	1	-	1	1	-	
	Total :		-	-	-	-	1	1	

Parking Check (Ta	able 7b)				
Vehicle Type	Re	eqd.	Achieved		
	No.	Area (Sq.mt.)	No.	Area (Sq.mt.)	
Car	1	13.75	1	13.75	
Total Car	1	13.75	1	13.75	
TwoWheeler	-	13.75	6	15.00	
Other Parking	-	-	-	10.49	
Total		27.50		39 24	

# FAR & Tenement Details

Block	No. of Same	Total Built Up Area (Sq.mt.)	Deductions (Area in Sq.mt.)	Proposed FAR Area (Sq.mt.)	Total FAR Area (Sq.mt.)	Tnmt (No.)	
			Parking	Resi.			
A (R1)	1	162.70	39.24	115.90	123.46	01	
Grand Total:	1	162.70	39.24	115.90	123.46	1.00	

#### Approval Condition:

This Plan Sanction is issued subject to the following conditions:

1.Sanction is accorded for the Residential Building at 2593/1866A, HBR LAYOUT, 5TH BLOCK , Bangalore.

a).Consist of 1Stilt + 1Ground + 2 only. 2. Sanction is accorded for Residential use only. The use of the building shall not be deviated to any

3.39.24 area reserved for car parking shall not be converted for any other purpose.

4.Development charges towards increasing the capacity of water supply, sanitary and power main has to be paid to BWSSB and BESCOM if any. 5. Necessary ducts for running telephone cables, cubicles at ground level for postal services & space

for dumping garbage within the premises shall be provided. 6. The applicant shall INSURE all workmen involved in the construction work against any accident / untoward incidents arising during the time of construction.

7. The applicant shall not stock any building materials / debris on footpath or on roads or on drains. The debris shall be removed and transported to near by dumping yard. 8. The applicant shall maintain during construction such barricading as considered necessary to prevent dust, debris & other materials endangering the safety of people / structures etc. in

& around the site. 9. The applicant shall plant at least two trees in the premises.

10.Permission shall be obtained from forest department for cutting trees before the commencement

11.License and approved plans shall be posted in a conspicuous place of the licensed premises. The building license and the copies of sanctioned plans with specifications shall be mounted on a frame and displayed and they shall be made available during inspections.

12.If any owner / builder contravenes the provisions of Building Bye-laws and rules in force, the Architect / Engineer / Supervisor will be informed by the Authority in the first instance, warned in the second instance and cancel the registration if the same is repeated for the third time. 13. Technical personnel, applicant or owner as the case may be shall strictly adhere to the duties and responsibilities specified in Schedule - IV (Bye-law No. 3.6) under sub section IV-8 (e) to (k). 14. The building shall be constructed under the supervision of a registered structural engineer. 15.On completion of foundation or footings before erection of walls on the foundation and in the case

of columnar structure before erecting the columns "COMMENCEMENT CERTIFICATE" shall be obtained. 16.Drinking water supplied by BWSSB should not be used for the construction activity of the building. 17. The applicant shall ensure that the Rain Water Harvesting Structures are provided & maintained in good repair for storage of water for non potable purposes or recharge of ground water at all times having a minimum total capacity mentioned in the Bye-law 32(a).

18.If any owner / builder contravenes the provisions of Building Bye-laws and rules in force, the authority will inform the same to the concerned registered Architect / Engineers / Supervisor in the first instance, warn in the second instance and cancel the registration of the professional if the same is repeated for the third time.

19. The Builder / Contractor / Professional responsible for supervision of work shall not shall not materially and structurally deviate the construction from the sanctioned plan, without previous approval of the authority. They shall explain to the owner s about the risk involved in contravention of the provisions of the Act, Rules, Bye-laws, Zoning Regulations, Standing Orders and Policy Orders of

20.In case of any false information, misrepresentation of facts, or pending court cases, the plan sanction is deemed cancelled.

Special Condition as per Labour Department of Government of Karnataka vide ADDENDUM (HosadaagiHoodike) Letter No. LD/95/LET/2013, dated: 01-04-2013 :

#### Registration of

Applicant / Builder / Owner / Contractor and the construction workers working in the construction site with the "Karnataka Building and Other Construction workers Welfare Board"should be strictly adhered to

2. The Applicant / Builder / Owner / Contractor should submit the Registration of establishment and list of construction workers engaged at the time of issue of Commencement Certificate. A copy of the same shall also be submitted to the concerned local Engineer in order to inspect the establishment and ensure the registration of establishment and workers working at construction site or work place. 3. The Applicant / Builder / Owner / Contractor shall also inform the changes if any of the list of

4.At any point of time No Applicant / Builder / Owner / Contractor shall engage a construction worker in his site or work place who is not registered with the "Karnataka Building and Other Construction workers Welfare Board".

1.Accommodation shall be provided for setting up of schools for imparting education to the children o f construction workers in the labour camps / construction sites. 2.List of children of workers shall be furnished by the builder / contractor to the Labour Department

3. Employment of child labour in the construction activities strictly prohibited. 4. Obtaining NOC from the Labour Department before commencing the construction work is a must. 5.BBMP will not be responsible for any dispute that may arise in respect of property in question. 6.In case if the documents submitted in respect of property in question is found to be false or fabricated, the plan sanctioned stands cancelled automatically and legal action will be initiated.

Percolition trench/pit >

DETAILS OF RAIN WATER HARVESTING STRUCTURES

is deemed cancelled.

conditions laid down along with this modified building plan approval.

date of issue of plan and building licence by the competent authority.

The modified plans are approved in accordance with the acceptance for

approval by the Assistant director of town planning (EAST ) on date: 12/08/2020 Vide lp number :

CROSS SECTION OF RAIN WATER

1.00M DIA PERCOLATION WELL

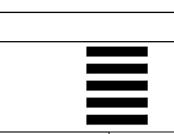
Note: Earlier plan sanction vide L.P No.\_

# Color Notes

ADEA STATEMENT (DDMD)

**COLOR INDEX** PLOT BOUNDARY ABUTTING ROAD

PROPOSED WORK (COVERAGE AREA) EXISTING (To be retained) EXISTING (To be demolished)



SCALE : 1:100

AREA STATEMENT (BBMP) VERSION NO.: 1.0.13		
PROJECT DETAIL:	·	
Authority: BBMP		
Inward_No: BBMP/Ad.Com./EST/0331/20-21	Plot SubUse: Plotted Resi development	
Application Type: Suvarna Parvangi	Land Use Zone: Residential (Main)	
Proposal Type: Building Permission	Plot/Sub Plot No.: 2593/1866A	
Nature of Sanction: NEW	Khata No. (As per Khata Extract): 2593/1866A	
Location: RING-III	Locality / Street of the property: HBR LAYOUT,	5TH BLOCK
Zone: East		
Ward: Ward-024		
Planning District: 311-Horamavu		
AREA DETAILS:		SQ.MT.
AREA OF PLOT (Minimum)	(A)	70.80
NET AREA OF PLOT	(A-Deductions)	70.80
COVERAGE CHECK		
Permissible Coverage area (	(75.00 %)	53.10
Proposed Coverage Area (66.09 %)		46.79
Achieved Net coverage area	ı ( 66.09 % )	46.79
Balance coverage area left (	8.91 % )	6.31
FAR CHECK	•	
Permissible F.A.R. as per zo	ning regulation 2015 ( 1.75 )	123.90
Additional F.A.R within Ring	I and II ( for amalgamated plot - )	0.00
Allowable TDR Area (60% o	, , , , , , , , , , , , , , , , , , ,	0.00
Premium FAR for Plot within	Impact Zone ( - )	0.00
Total Perm. FAR area ( 1.75		123.90
Residential FAR (93.88%)		115.89
Proposed FAR Area		123.45
Achieved Net FAR Area (1.74)		123.45
Balance FAR Area ( 0.01 )		0.45
BUILT UP AREA CHECK	<u>'</u>	
Proposed BuiltUp Area		162.70
Achieved BuiltUp Area		162.70

### Approval Date: 08/12/2020 4:31:17 PM

### Payment Details

C- N-	Challan	Receipt Amount (INID)		Payment Mode	Transaction	Payment Date	Remark
Sr No.	Number	Number Amount (INR)	Number		i ayineni bate		
1	BBMP/8445/CH/20-21	BBMP/8445/CH/20-21	976	Online	10842657831	08/06/2020	
I   BBIVIP/0443	DDIVIP/0443/CH/20-2 I	DDIVIP/0443/CH/20-21	970	Online	10042037031	1:32:04 PM	-
	No.	Head			Amount (INR)	Remark	
	1	Scrutiny Fee			976	-	

OWNER / GPA HOLDER'S SIGNATURE

OWNER'S ADDRESS WITH ID NUMBER & CONTACT NUMBER :

PRAVEEN KUMAR IN AND VEFNA PINO-2593/1866A H BR

LAYOUT, 5TH BLOCK

ARCHITECT/ENGINEER /SUPERVISOR 'S SIGNATURE MEHBOOB BASHA 03, VENKATARANGAPUR 3150/2007-08

PROJECT TITLE : This approval of Building plan/ Modified plan is valid for two years from the

PLAN OF PROPOSED RESIDENTIAL BUILDING AT SITE NO-2593/1866 A, SITUATED AT 5TH BLOCK H BR LAYOUT, NEW WARD NO-24, BANGALORE.

DRAWING TITLE : 741359147-30-07-2020

12-42-43\$\_\$6M12M-SGFS-VASU-OL

SHEET NO : 1

BHRUHAT BENGALURU MAHANAGARA PALIKE

BBMP/AD.COM./EST/0331/20-21 subject to terms and

CROSS SECTION OF

PERCOLATION PIT/TRENCH

ASSISTANT DIRECTOR OF TOWN PLANNING (EAST